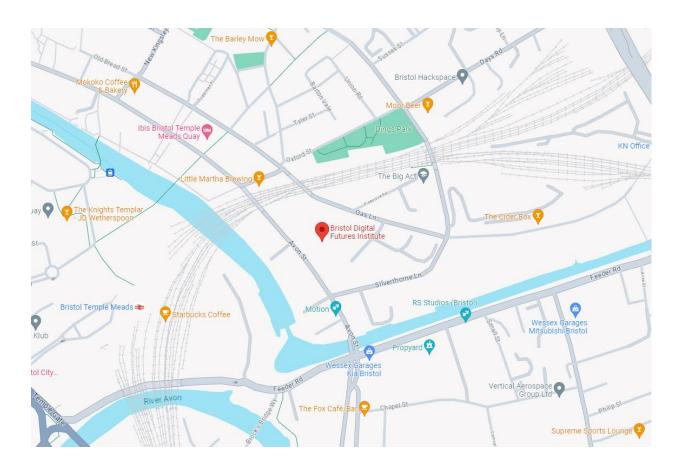


Guide with directions to Bristol Digital Futures Institute 65 Avon Street, Bristol BS2 0PZ

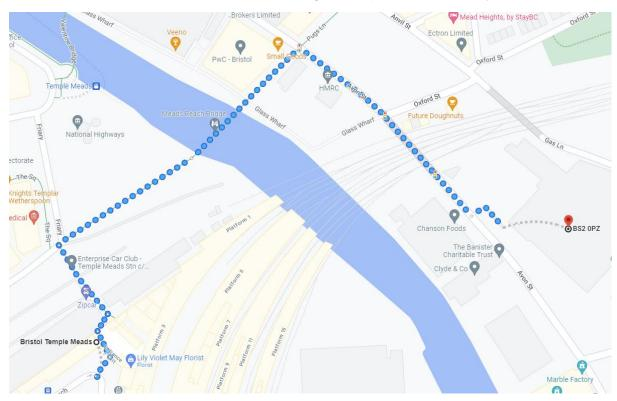
Please see below the different ways you can get to BDFI.



1. Temple Meads Railway Station

1.1 <u>On foot</u>

Please follow the below directions when arriving at Temple Meads Railway Station:



↑	Walk north-west towards Friary
	315 ft
\rightarrow	Turn right onto Friary
	387 ft
↑	Continue onto Meads Reach Bridge
	374 ft
\rightarrow	Turn right onto Avon St
	0.1 mi
←	Turn left
	105 ft

1.2 By taxi

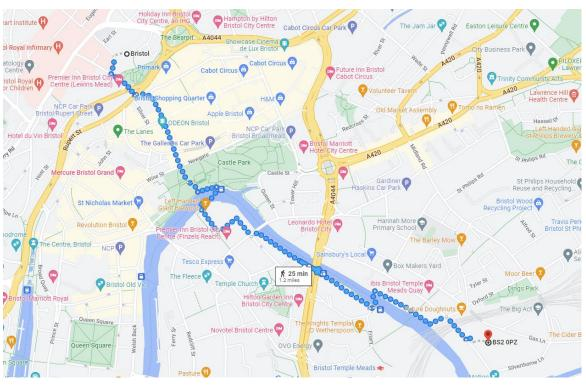
There are taxis available at the front of Temple Meads railway station. The postcode of BDFI is BS2 0PZ. The ride should only take a few minutes. Close to the entrance is a small parking bay in front of the ATS building that can be used as a drop-off point. It is highlighted in yellow on the map. The entrance is marked with a red cross.



2. Central Bristol - Bristol Bus Station

2.1 On foot

If you arrive by bus, please follow the directions below.



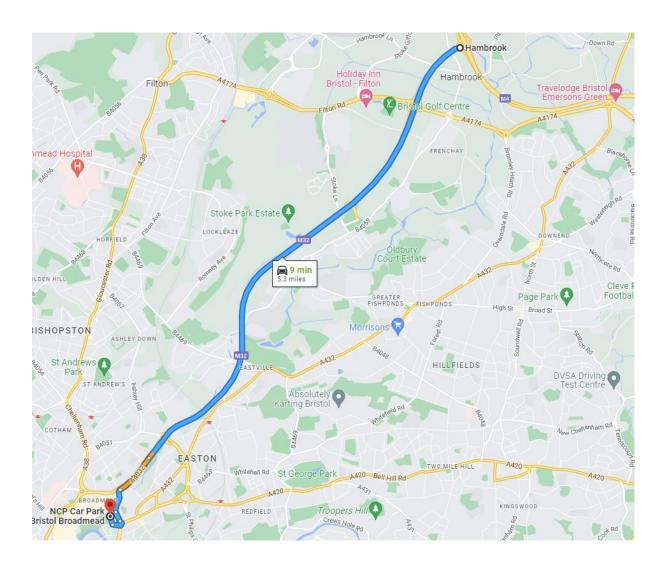
1	Walk south on Whitson St towards Lower Maudlin St
	194 ft —
←	Turn left onto Lower Maudlin St
	348 ft —
←	Turn left onto The Haymarket/A38
	26 ft
7	Slight right onto Union St
	0.2 mi
←	Turn left towards Castle Bridge
	66 ft
\rightarrow	Turn right towards Castle Bridge
	118 ft —
ᠳ	Turn left towards Castle Bridge 1 Take the stairs
	207 ft —
\rightarrow	Turn right onto Castle Bridge
	328 ft
5	Slight left onto Hawkins Ln
	299 ft



3. Arriving by car from outside Bristol

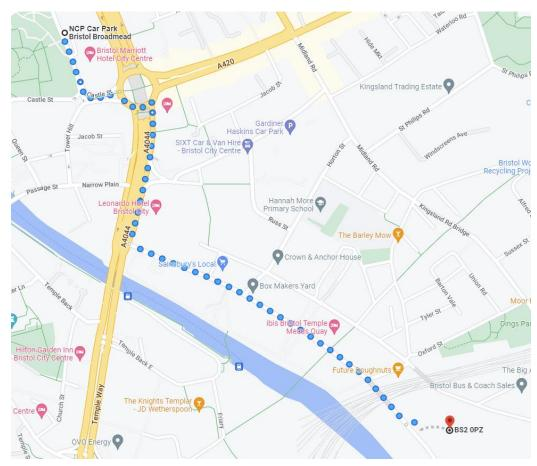
3.1. By car to nearest NCP carpark

If you are diving to Bristol using M4 please merge into M32 at J19 to get to the Broadmead NCP carpark, the closest NCP car park to the Showroom. The postcode for this car park is BS1 3AF. Once you are on M32 please follow the directions below:



3.2. On foot from the NCP carpark

Please follow the directions below to walk to BDFI from the NCP carpark:



NCP Car Park Bristol Broadmead

Lower Castle St, Bristol BS1 3AF

1	Walk south-east on Lower Castle St
	295 ft —
7	Slight right towards Old Market Roundabout
	276 ft —
Ф	At Old Market Roundabout, take the 3rd exit onto the Avon St slip road
	276 ft —
Ý	Keep left at the fork to continue towards Avon St
	0.1 mi
\vdash	Turn left onto Avon St
	0.3 mi
\vdash	Turn left
	105 ft